Illinois' Digital Past The Application of On-Line Historical Aerial Photography for Assessing Landscape Changes

Donald Luman
Illinois State Geological Survey
Illinois Department of Natural Resources
615 East Peabody Drive
Champaign, IL 61820
dluman@isgs.uiuc.edu

Governor's Conference on the Management of the Illinois River System

October 4-6, 2005




Illinois' Digital Past – Introduction

"Through the aerial photograph, the landscape revealed to the camera lens is translated into visual language. The visual message is universal, direct, immediate, easily understood, always available for reexamination, and independent of secondary sources. The aerial photograph captures scenes and events that have vanished with time, and the testimony it embodies is unassailable...The scene that appears in a single aerial photograph is a link in the chain of the landscape's ever-changing and ever-evolving history; there is a story that preceded it, and another one that followed it."

From: Historical Aerial Photograph Collection of Israel,

Department of Geography, The Hebrew University of Jerusalem


Illinois' Digital Past – Introduction



On May 12, 1933, President Franklin Roosevelt signed into law the Agriculture Adjustment Act, which was originally administered by the United States Department of Agriculture, Agricultural Adjustment Administration (now the USDA-FSA).


Since the mid-1930s, the USDA has periodically acquired statewide aerial photography. In the 1980s, all of the original 7x9 and 9x9-inch silver nitrate negatives for Illinois' oldest aerial photography were destroyed at the National Archives.

Prior to the destruction of the original negatives, the National Archives did make copy negatives, but these are of very poor quality and essentially useless. Therefore, photographic paper prints made from the original negatives remain as the only primary record of this earliest aerial photography for Illinois.



Full Scale Enlargement





Full Scale Enlargement



Illinois' Digital Past





Masking tape affixed to a 1946 aerial photograph, resulting in tearing away of the emulsion when it was removed.

Portion of a 1939 aerial photograph defaced with numerous pencil lines and annotation.



Cranberry Lake and Marsh Round Lake Beach Lake County, Illinois

July 1939



In Illinois, the first-time, statewide coverage of the USDA-AAA aerial photography was acquired primarily during the period of 1938-1941. It is now widely recognized as a unique record of the cultural and physical landscapes of Illinois.

USDA-AAA aerial photography is intensively used by government agencies, surveyors, planners, consulting scientists and engineers, and other individuals for diverse purposes ranging from determination of past land uses, as a foundation for restoration projects of natural areas, assessing historical changes, and a variety of other resource applications.

A detailed state listing of federal aerial photography is available on-line at the USDA Aerial Photography Field Office, and the original film for Illinois statewide aerial photography extending back to 1955 is also archived at the USDA-APFO (http://www.apfo.usda.gov/).

April 1999



Sample county listing from the USDA-APFO Film Catalog. Digitization of the original aerial photography film listed below is a standard APFO data product and is made available for a fee on CD, DVD and other media. (http://www.apfo.usda.gov/filmcatalogs/il.pdf)

ALEXANDER COUNTY

FRONT AND WEST; TAMMS, IL 62988-0158

Telephone Number: (618) 747-2305

17003 (BFZ) Square Mile Land Use: 248

PROG	%COV	YEAR	RES SCL			QTY I	REC	T REMARKS
NAPP3	100	1998	40	BW			N	
NAPP2	100	1996	40	BW			Ν	
NRCS	100	1993	40	BW	LI	1	Ν	PROJECT SHEET 7
NAPP1	100	1988	40	CIRP	SI	1	Y	
NHAP1	100	1982	60	CIRP			Ν	
FSA	100	1980	40	BW	PΙ	4	Ν	2320
FSA	100	1971	20	BW	PΙ	2	Ν	2319
FSA	100	1965	20	BW	PI	4	Ν	2318
SCS	100	1960	8	BW	PΙ	1	Ν	HORSESHOE LAKE
SCS	100	1960	10	BW	PΙ	1	Ν	BROWNSVILLE CREEK
FSA	100	1959	20	BW	PΙ	1	Ν	2317
FSA	100	1956	20	BW	PI	1	N	2316

Illinois Historical Aerial Photography Digital Archive Project

2001: Digital preservation project initiated by the Illinois Department of Natural Resources and the Illinois Department of Transportation to scan the 1936-1941 aerial photography for 25 Illinois counties.







Office of Resource Conservation













Environmental Planning

2003: USACE-Rock Island District provided funding to develop the Illinois Historical Aerial Photography (ILHAP) website, establishing on-line access to the digital archive.

2004-2005: Federal IMLS National Leadership Grant awarded to ISL and ISGS for extending the ILHAP digital archive and website enhancements, and to establish standards.







July 15, 2005: Submission of proposal to NEH Grants to Preserve and Create Access to Humanities Collections.

Illinois Natural Resources Geospatial Data Clearinghouse

1938-1941 Illinois Historical Aerial Photography Project

Download Photos

Layers

Interstates

Open Water

Refresh Map

Rivers & Streams

O Project Counties

🕰 Zoom In

Zoom Out

وس} Pan

Rrevious Extent Zoom Full Extent

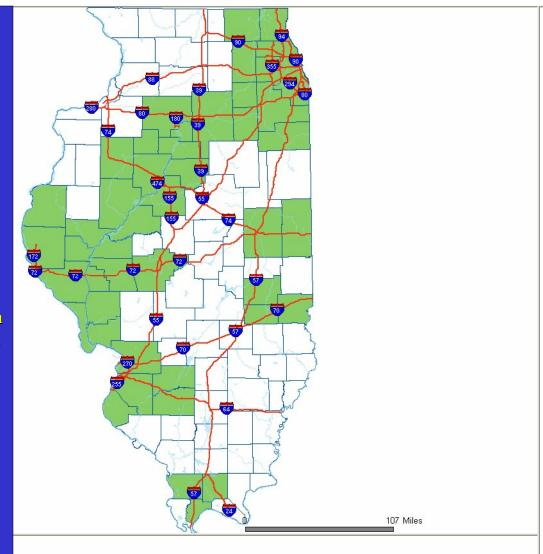
Select Multiple ₹ View One Photo ✓ Clear Selection

🕮 Print

■ Legend or Laγers

ILHAP Project Status

- Digitization completed for 15,915 of Illinois' oldest statewide aerial photographs (45 counties)
- On-line Internet access is available through the **ISGS** Clearinghouse website at the URL address shown below
- Since the ILHAP website was established in late 2003, there have been over 2 million photos viewed or downloaded
- Digitization of 5,300 additional photos (14 counties) is needed to complete a digital archive of the oldest statewide aerial photographs for the entire Illinois River Basin



http://www.isgs.uiuc.edu/nsdihome/webdocs/ilhap/

1938-1941 Illinois Historical Aerial Photography Project

Collection History Print Scanning

Download (text-based)
Download (interactive)

Access Illinois Historical Aerial Photography by County

Digital versions of ILHAP photographic paper prints are available by county as MrSID compressed <filename> sid files, which can be saved to your desktop. Alternatively, the sid files may be viewed either with your Web browser, after the installation of a plug-in, or an image viewer. LizardTech MrSID Plug-Ins and Viewers are available free of charge; download the ExpressView Browser Plug-in or the MrSID Viewer. Please read the Illinois DNR digital data License Agreement before you proceed.

You will also need ilhapmeta zip, which contains the following:

- ilhap gen, overall metadata for the county aerial photograph collections.
- ilhap nav, generic metadata for the county index data layers.
- 1 index, metadata for the schematic (line) indexes.
- p index, metadata for the photo mosaic indexes.

Individual prints are organized in tables by county, table cells containing the files which best delineate the county boundary are highlighted in light blue. Flight lines for each county are oriented either west to east or north to south. Identical exposure numbers occur within a table because exposures are furthur classified in the file name by roll number.

Links for each scanned print are displayed in the county tables by exposure number, the shape of the county will be distorted in the flight line direction. Prints located well outside the county boundary were not scanned; refer to the adjacent county to obtain photographs of the subject area. Prints that are unavailable within a county boundary were missing from all known photograph collections at the time of scanning.

ILHAP Scanned Prints are Available for Viewing and Download for 45 Counties

- 1938 Adams
- 1938 Brown
- 1941 <u>Bureau</u>
- 1940 <u>Calhoun</u>
- 1938 Cass
- 1940 Champaign
- 1938 & 1939 Clark
- 1938 Clinton
- 1938 & 1939 Coles
- 1938 & 1939 Cook
- 1939 Cumberland
- 1939 DuPage
- 1938 Fulton
- 1937 Greene
 1940 Grundy

- 1938 <u>Hancock</u>
- 1941 Jersey
- 1938 Johnson
- 1939 Kane
- 1939 Kankakee
- 1959 Kankake
- 1939 <u>Kendall</u>
- 1940 Knox
- 1939 Lake
- 1939 LaSalle
- 1939 McHenry
- 1941 Madison
- 1939 <u>Marshall</u>
- 1939 <u>Mason</u>
 1940 Monroe
- 1941 Morgan

- 1939 Peoria
- 1939 Pike
- 1938 <u>Pulaski</u>
- 1939 <u>Putnam</u>
- 1940 St. Clair
- 1938 & 1939 Sangamon
- 1938 Schuyler
- 1941 Scott
- 1938 Stark
- 1939 Tazewell
- 1938 Union
- 1936 <u>Official</u>
- 1940 <u>Vermilion</u>
 1938 Washington
- 1939 Will
- 1939 Woodford



Reference indexes for each county are housed at the University of Illinois Map and Geography Library. These indexes are either hand-drawn representations of approximate print locations (line index), or photograph-mosaics of the prints flown for a single county (photo index). Compressed digital versions of these indexes are available for download or viewing on the Web Pages listed above. These indexes can be difficult to interpret. The majority of counties are depicted on one index sheet, but some counties are divided into multiple sheets.

Index data layers for each county are also offered in ESRI Shapefile format on the Web Pages listed above. These indexes contain record-level metadata for each photograph, including digital file name, flight line, county name, USDA county code, roll and exposure numbers, agency which contributed the original photographic paper print for scanning, date flown, time flown (if available), CD-ROM on which the original file is stored at the ISGS, and any additional notes.

This clearinghouse is maintained by the Illinois State Geological Survey

Collection History Print Scanning Download (text-based)
Download (interactive)

Historical Aerial Photography for Peoria County, Illinois



ILHAP County Code: BXF Flightline Orientation: West to East Number of Flightlines: 17 Year of Photography: 1939

Line Index: <u>Peoria</u> (8.9 Mb)
Photo Index: <u>Peoria NW</u> (4.1 Mb)
Photo Index: <u>Peoria NE</u> (3.7 Mb)
Photo Index: <u>Peoria S</u> (3.7 Mb)

Index Data: peoria.zip

	Highlighted	table	cells:	indicate	files	that	best	delineate	the	county	boundary	10
--	-------------	-------	--------	----------	-------	------	------	-----------	-----	--------	----------	----

- The shape of the county is distorted in the flight line direction.
- · Links are displayed by exposure number.
- File names include codes for county, roll number, and exposure number.

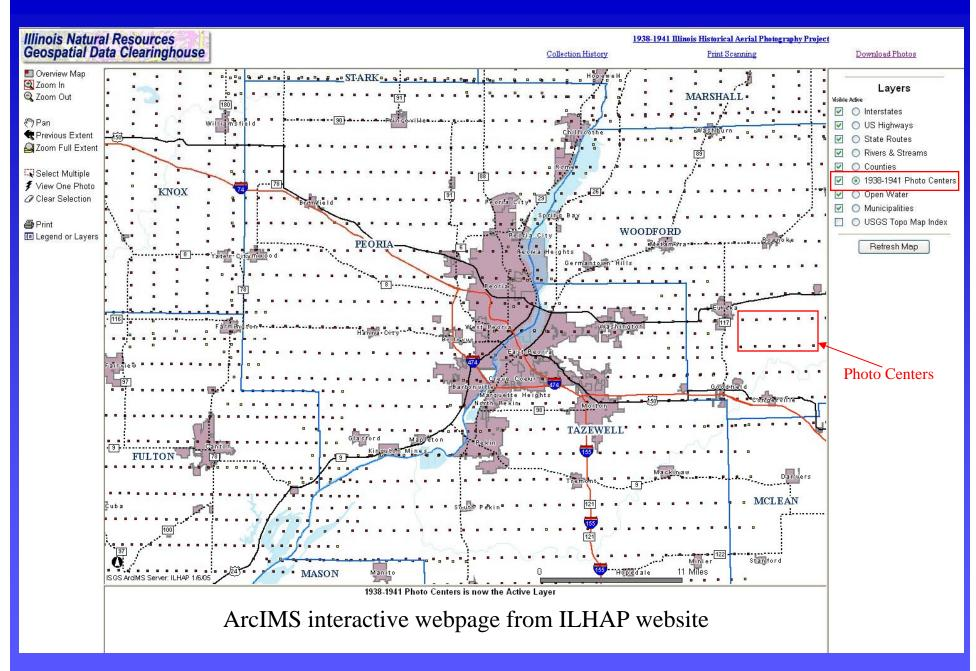
Fli	ghtline	е													West	to Eas	t										
	1	153	152	151	150	149	148 1	47 1	46	145	144	143	142 14	1 140	139 138	137	136	135	134 1	33 132	131 130	129	128 12	27 126	125	124	123
	2	154 155 <u>156</u> <u>157</u> <u>158</u> <u>159</u>				159 1	60 1	61	162	163	164	165 <u>1</u> 6	<u>3 162</u>	161 160	159	<u>158</u>	157	156 1	55 122	121 120	119	118 11	17 116	<u>115</u>	114 1	<u>13</u> 112	
	3	88	89	90	91	92	93	94	95	96	97	98	99	100	101 102	103	104	105	106	107	108 109	110	111 62 6	53	64 65		<u>66</u> 67
	4	87	86	<u>85</u>	84	83	82	<u>81</u>	80	79	78	77	76	<u>75</u>	74 73	72 <u>54</u>	<u>55</u>	<u>56</u>	<u>57</u>	<u>58</u> <u>59</u>	60 61	71 70	69	<u>68</u> <u>6</u>	7 66	65	
	5	27	28	29	30	<u>31</u>	<u>32</u>	<u>33</u>	<u>34</u>	<u>35</u> 3	6 37	38	<u>39</u>	49	<u>50</u> <u>51</u>	<u>52</u>	<u>53</u>	<u>54</u>	<u>55</u>	<u>56 57</u>	58 59	<u>60</u>	61 6	52 6	3	64	
	6		50	49 4	8 47	46	45	44	43	42 4	1 40	132	131	130	129 128	127	126	125	124 1	23 122	121 120	119	118 11	17	116		
N	7		96	<u>97</u>	98	99	100 1	01 1	02	21	22	23 24	25	26 103	104 105	106	107	108	109 1	10 111	112 113	114	115				
1000	8	95	94	<u>93</u>	92	<u>91</u>	90	89	<u>88</u>	<u>87</u>	86	<u>85 84</u>	83	<u>82</u>	<u>81</u>	80	79	78	<u>77</u>	<u>76 75</u>	74 73	72	71 7	70			
to	9		25	24	23	22	<u>21</u>	<u>20</u>	<u>19</u>	<u>18</u>	<u>17</u>	<u>16</u> <u>15</u>	<u>14</u> <u>1</u>	3 12	<u>11</u>	10	2	8	7	6 5	4 3	2	1				
	10		45	<u>46</u>	47	<u>48</u>	<u>49</u>	<u>50</u>	<u>51</u>	<u>52</u>	<u>53</u>	<u>54 55</u>	<u>56</u> <u>5</u>	<u>7 58</u>	<u>59</u>	<u>60</u>	<u>61</u>	<u>62</u>	<u>63</u>	64 65	66 67	<u>68</u>	69				
S	11		171	<u>170</u>	169	168	167 1	66 1	65	164	150	149 148	147 <u>14</u>	<u>6 145</u>	144	143	142 141	140	139 1	38 137	136 135	134	133				
	12	26	27	28	<u>29</u>		<u>30</u>	<u>31</u>	<u>32</u>	<u>33</u>	<u>34</u>	<u>35 36</u>	<u>37 3</u>	8 39	<u>40</u>	41	42 43	44	45	46 47	48						
	13		14	<u>13</u>	12	44	43	42	41	<u>40</u>	39	<u>38 37</u>	<u>36</u> <u>3</u>	5 34	<u>33</u>	32	31 3	30 29	28	<u>27</u> 36	5						
	14	11	10	9	8	7	6	5	4	3	2	1 25	24 2	3 22	21	20	<u>19</u>	18	17	<u>16</u>							
	15							1	2	3	4	<u>56</u>	7	<u>8</u> 9	<u>10</u>	11	12	<u>13</u>	14	15							
	16							53	<u>52</u>	<u>51</u>	24	25 <u>26</u>	27 2	8 29	<u>30</u>	<u>31</u>	<u>32</u>	<u>33</u>	34								
	17							76	77 7	<u>8 79</u>	80	<u>81</u>															

This clearinghouse is maintained by the Illinois State Geological Survey.

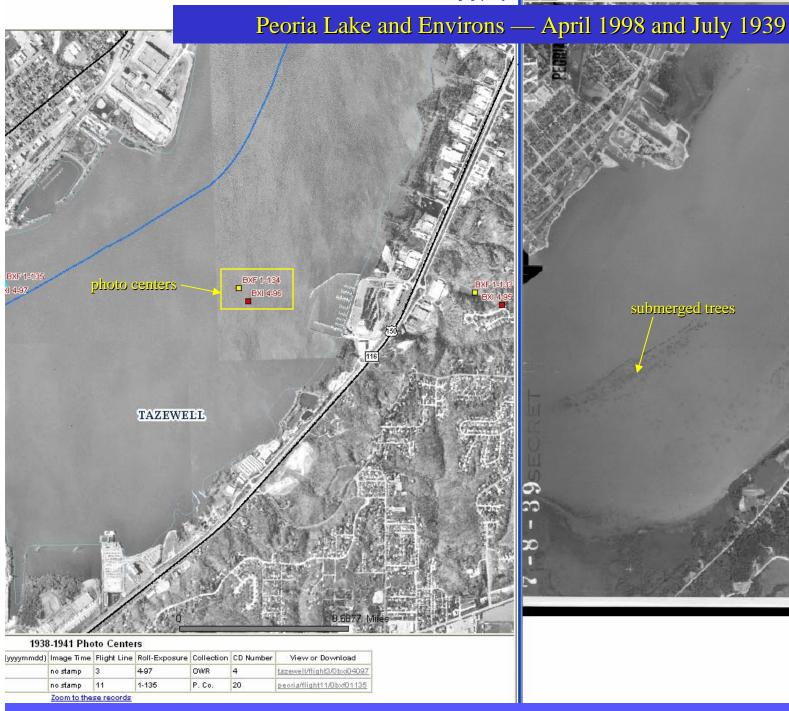
Governor Blagojevich | State of Illinois | IDNR Home | IDNR Disclaimer | ISGS Home



On-Line Digitized 1939 Peoria County Photo Index

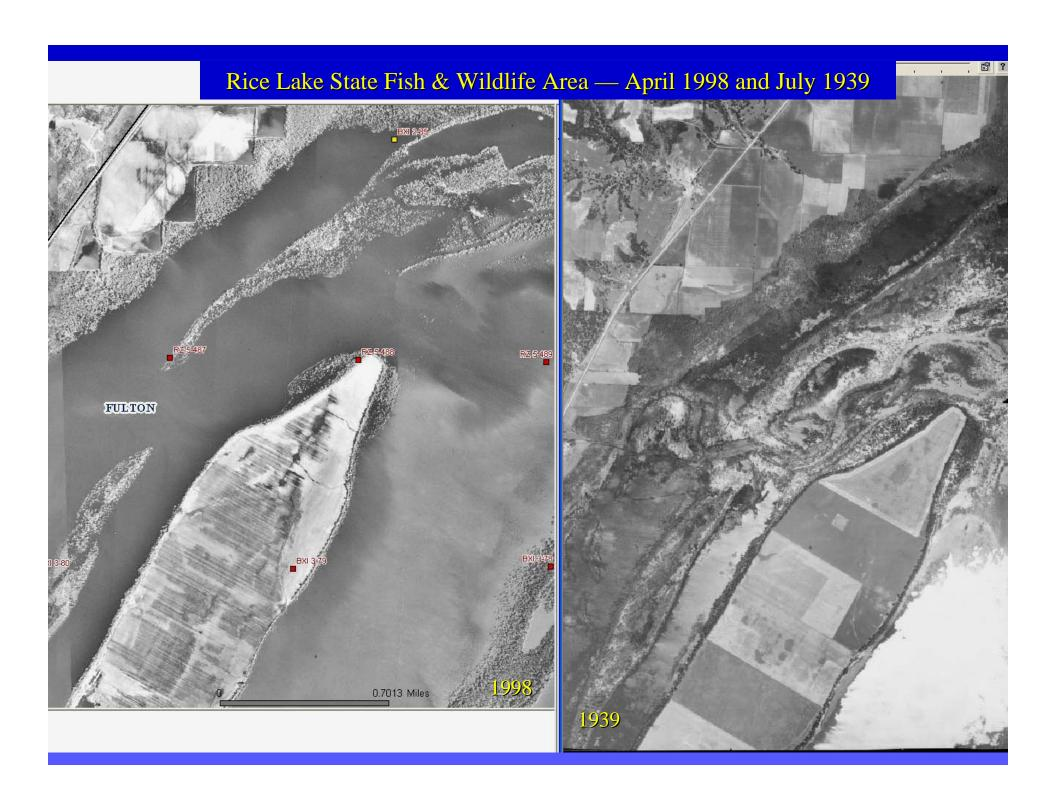


http://www.isgs.uiuc.edu/nsdihome/webdocs/ilhap/










Rice Lake State Fish & Wildlife Area — July 1939





Gages Lake and Environs – Lake County, Illinois 1939-1999 Comparison





Cache River and Environs – Pulaski & Alexander Counties August 23, 1938







"The rate of deforestation in southern Illinois during the early part of the 20th century rivals, and in some areas surpasses that of tropical deforestation occurring today." (Illinois Department of Natural Resources)